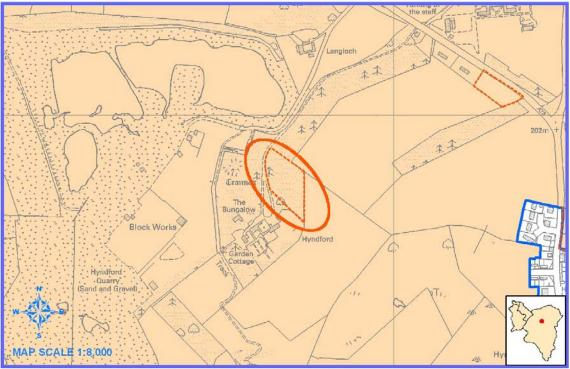


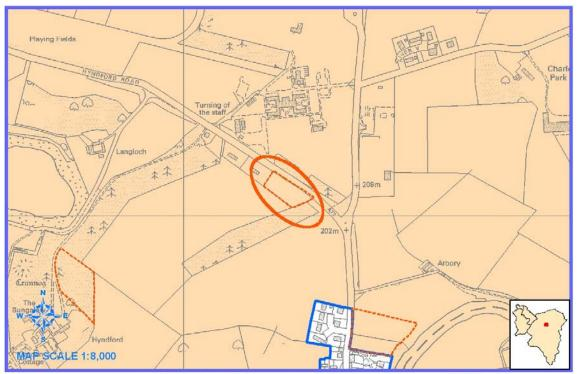
© Crown copyright and database right 2012. All rights reserved. Ordnance Survey Licence number 100020730

CL/65/004



© Crown copyright and database right 2012. All rights reserved. Ordnance Survey Licence number 100020730

CL/65/005



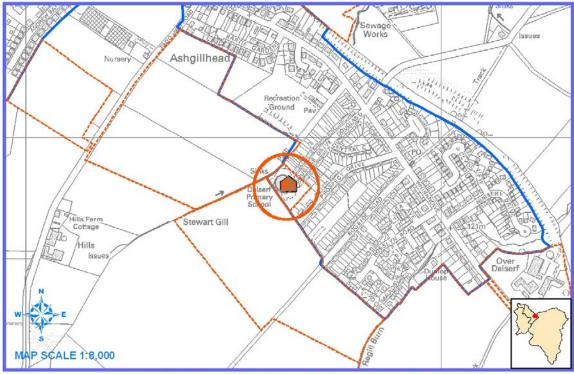
© Crown copyright and database right 2012. All rights reserved. Ordnance Survey Licence number 100020730

QGE TTI, 本个 千千 、.hΤ, , On. att. Q 1T/ NT11 * 个 TITT Douglas West El Sub Sta - Sinks 1T/, Issue * Issues Issues Spr 0 Scrogton MAR SCALE 1:8/000

CL/65/006

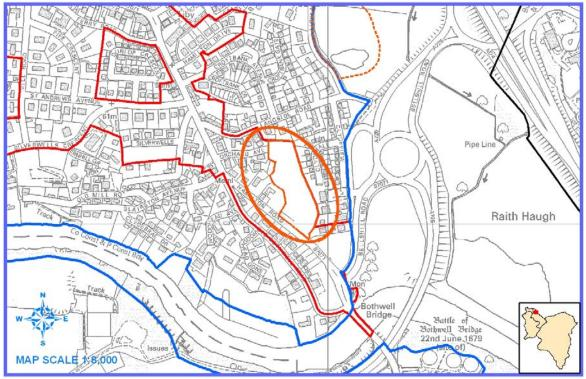
© Crown copyright and database right 2012. All rights reserved. Ordnance Survey Licence number 100020730

CL/65/009



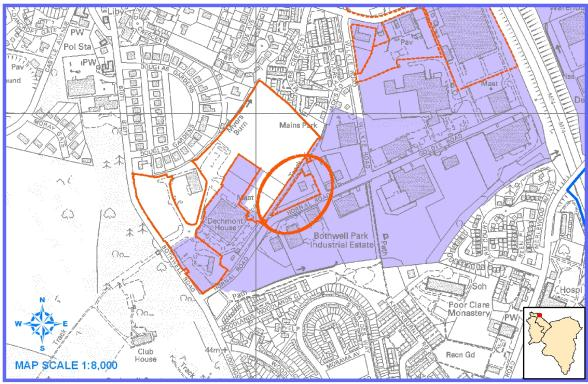
© Crown copyright and database right 2012. All rights reserved. Ordnance Survey Licence number 100020730

HM/81/005



© Crown copyright and database right 2012. All rights reserved. Ordnance Survey Licence number 100020730

HM/82/005



© Crown copyright and database right 2012. All rights reserved. Ordnance Survey Licence number 100020730

HM/82/009



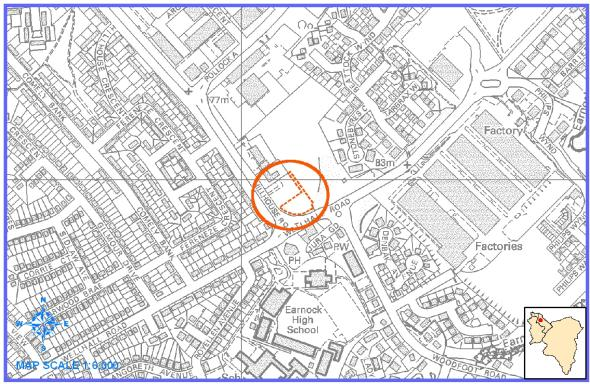
© Crown copyright and database right 2012. All rights reserved. Ordnance Survey Licence number 100020730

HM/85/003



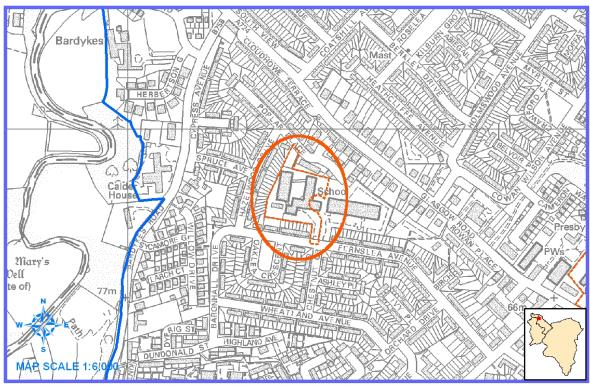
© Crown copyright and database right 2012. All rights reserved. Ordnance Survey Licence number 100020730

HM/85/004



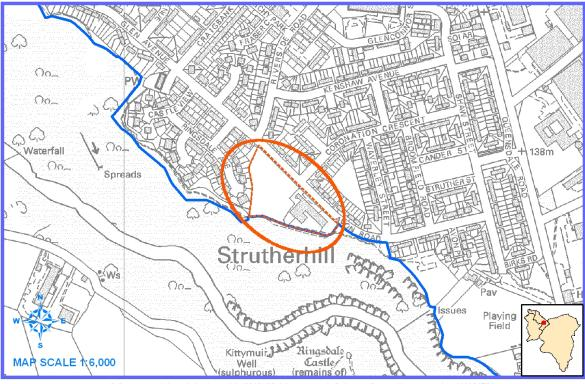
[©] Crown copyright and database right 2012. All rights reserved. Ordnance Survey Licence number 100020730

HM/85/010



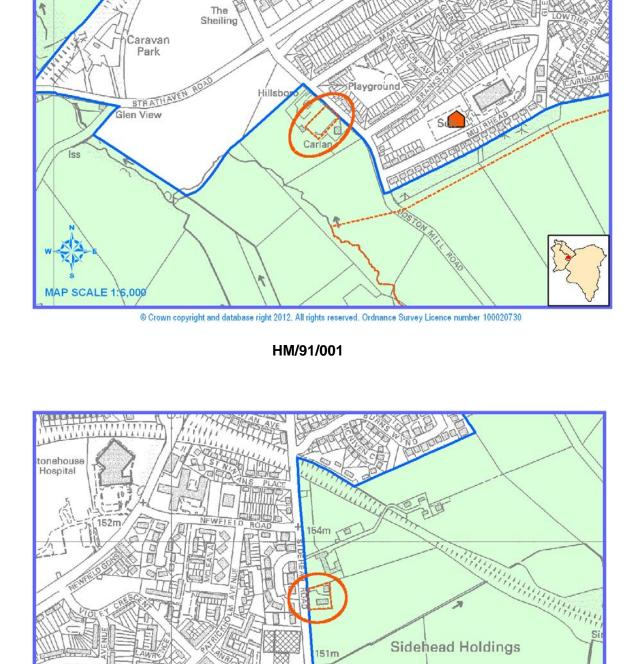
© Crown copyright and database right 2012. All rights reserved. Ordnance Survey Licence number 100020730

HM/85/012



© Crown copyright and database right 2012. All rights reserved. Ordnance Survey Licence number 100020730

HM/86/002



167m

© Crown copyright and database right 2012. All rights reserved. Ordnance Survey Licence number 100020730

D

HM/91/002

SSU85

111



© Crown copyright and database right 2012. All rights reserved. Ordnance Survey Licence number 100020730

HM//92/003